

House District 01A:

Counties: Kittson, Roseau, Pennington, majority of Marshall.

Cities: Thief River Falls (8573) Roseau (2633)

Notes: No Splits

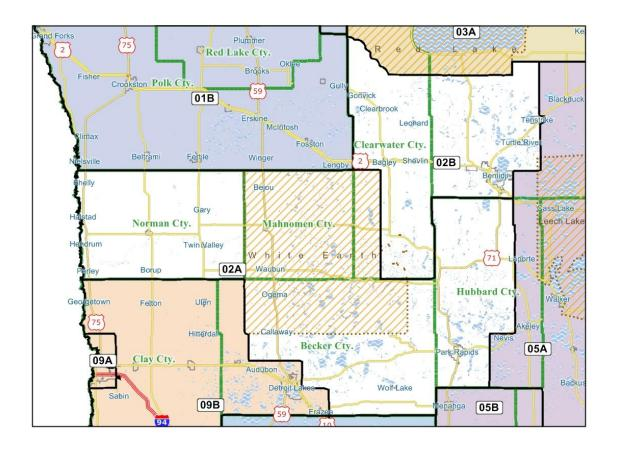
House District 01B:

Counties: SW Portion of Marshall, Polk, Red Lake **Cities:** East Grand Forks (8601) Crookston (7891)

Notes: No Splits

Senate District 01:

Description: Full six Counties. Sugar beet community of interest. The area had significant population loss and is very close to a least changes model for this area.



House District 02A:

Counties: Norman, Mahnomen, parts of Hubbard, Clearwater, and Becker

Cities: Park Rapids (3709), Ada (1707) Community of Interest: White Earth Tribe

Notes: No city splits

House District 02B:

Counties: Parts of Clearwater and Beltrami

Cities: Bemidji (13,431), Northern TWP (4657), Bemidji TWP (3134), Grant Valley TWP

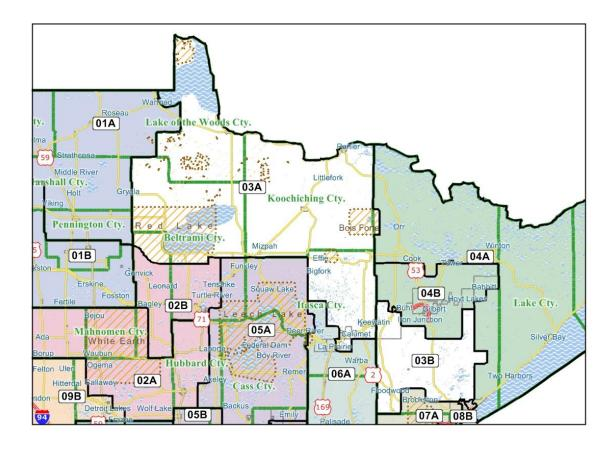
(2029)

Community of Interest: Bemidji and its surrounding communities and townships are

kept together.

Senate District 02:

Description: Full counties of Norman, Mahnomen while respecting the White Earth Tribal presence in the area.



House District 03A:

Counties: Lake of the Woods, Koochiching, parts of Clearwater, Beltrami and Itasca.

Cities: International Falls (6424), Coleraine (1970), Baudette (1106) Bois Forte and Red Lake reservations are kept whole and are together.

Communities of Interest: Keeps Kelliher and Northome together, which comprise the

majority of the school district in that area.

House District 03B:

Counties: Portion of St. Louis

Cities: Hibbing (16,361), Chisolm (4,976), Rice Lake TWP (4095)

Communities of Interest: Keeps Hibbing and Chisolm and their surrounding

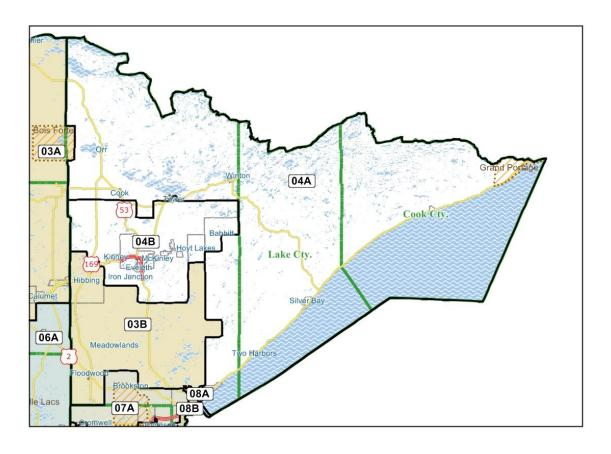
communities in the same house seat as it has been in past decades.

Senate District 03:

Counties: Lake of the Woods, Koochiching, parts of Clearwater, Beltrami, Itasca, and St.

Louis.

Notes: No split cities



House District 04A:

Counties: Lake, Cook, parts of St. Louis

Cities: Duluth (7642), Two Harbors (3745), Ely (3460)

Cities Split: The city of Duluth's population is 86,265 and must be within three house seats. The portion of Duluth that is not in SD 08 lies within this district, and is tied to the

communities along HWY 61 that travel along the North Shore.

House District 04B:

Counties: all within St. Louis county

Cities: Virginia (8712), Eveleth (3718), Mountain Iron (2869)

Communities of Interest: Keeps the quad cities together as St. Louis County

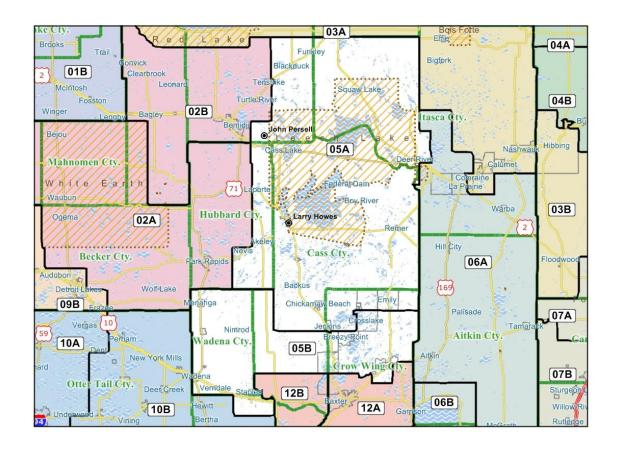
Commissioner Ron Dicklich asked the legislature to do.

Senate District 04:

Counties: Lake, Cook, parts of St. Louis

Notes: The Iron Range area as a whole saw a substantial loss of population over the last

ten years, approximately 30,000 people.



House District 05A:

Counties: Parts of Cass, Beltrami, Crow Wing, Itasca, and Hubbard counties.

Cities: Pike Bay TWP (1610), Shingobee TWP (1514), Frohn TWP (1433), Pine River (944),

Walker (941)

Communities of Interest: To keep the Leech Lake tribe whole you must split the surrounding counties of Beltrami and Hubbard.

Pairing: Keeping this tribe whole, along with declining populations in areas to the west required expanding farther into Hubbard County and caused a pairing of Larry Howes (GOP) and John Persell (DFL).

House District 05B:

Counties: Wadena, parts of Cass, Crow Wing, and Todd.

Cities: Wadena (4022), Staples (2981), Crosby (2386), Breezy Point (2346)

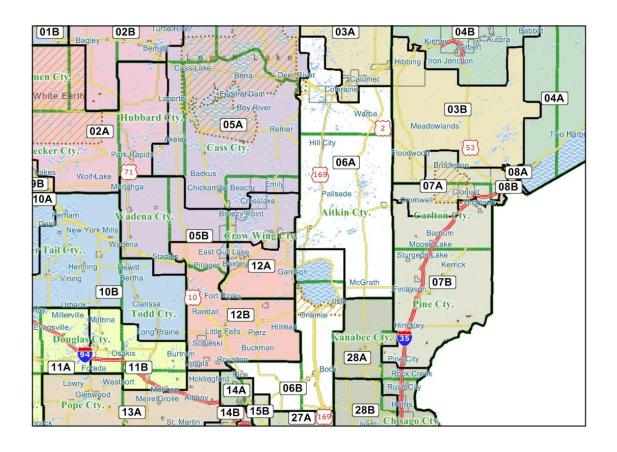
Notes: Splits Todd County to keep the entire city of Staples (in Todd and Wadena

counties) whole.

Pairing: Open seat because of pairing to the north

Senate District 05:

Counties: All Wadena, Portions of Todd, Cass, Crow Wing, Hubbard, Beltrami, Itasca **Communities of interest:** While respecting the Leech Lake tribal boundaries we are still able to keep a vast majority of the lakes area together in this region.



House District 6A:

Counties: Portion of Itasca and Majority of Aitkin

Cities: Grand Rapids (10,869), Deer Lake TWP (3495), Cohasset (2698), Aitkin (2165)

House District 6B:

Counties: All of Mille Lacs, SW Portion of Aitkin, Rural Benton

Cities: Princeton (4698), Milaca (2946), Foley (2603)

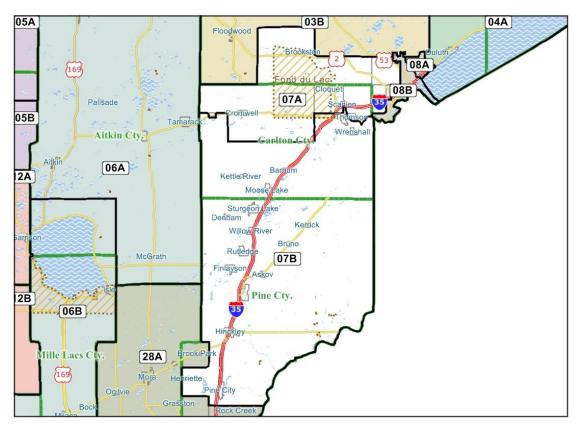
Reservation: Mille Lacs

Community of Interest: Keeps all of Lake Mille Lacs in one district, which is a key

economic and tourist attraction for fishermen and families in Minnesota.

Senate District 06:

Counties: All of Aitkin, Mille Lacs and portions of Itasca and Benton



House District 07A:

Counties: Portions of St. Louis and Carleton

Cities: Cloquet (12,124), Hermantown (9414), Thomson TWP (5003), Proctor (3057)

Reservation: Fond du Lac

Notes: There was significant growth in this area even though the rest of the Iron Range had seen significant population loss. Districts recognize importance of preserving the communities surrounding the tribe while recognizing the natural communities of interest.

House District 07B:

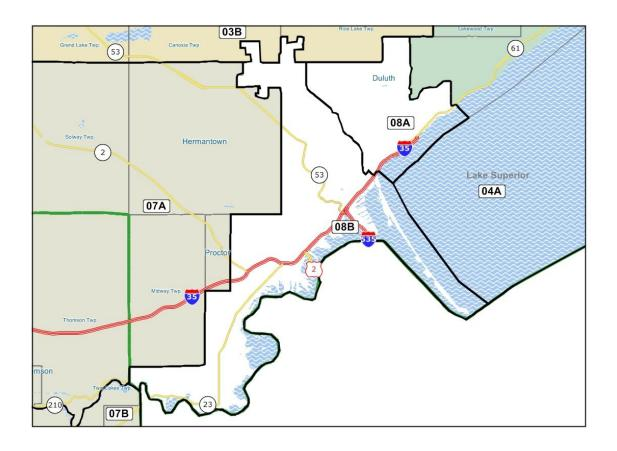
Counties: Majority of Pine, Southern Carlton

Cities: Pine City (3123), Sandstone (2849), Moose Lake (2751)

Senate District 07:

Description: All of Carlton, Majority of Pine, Portions of St. Louis

Communities of Interest: Preserves the community of interest that surrounds the Fond du Lac tribal community, and keeps the communities of Cloquet, Hermantown and Proctor in their own seats as opposed to pairing them in an "Iron Range" Senate District.



House District 08A:

Counties: All within St. Louis county.

Cities: Duluth (39,405) (Must be split into three house districts at population of 86,265)

Communities of Interest: The following Duluth neighborhoods: all of Kenwood, Woodland, East Hillside, ChesterPark/UMD, Endion, Congdon Park, and portions of Central Hillside, Lakeside-Lester Park, and the Central Business District.

House District 08B:

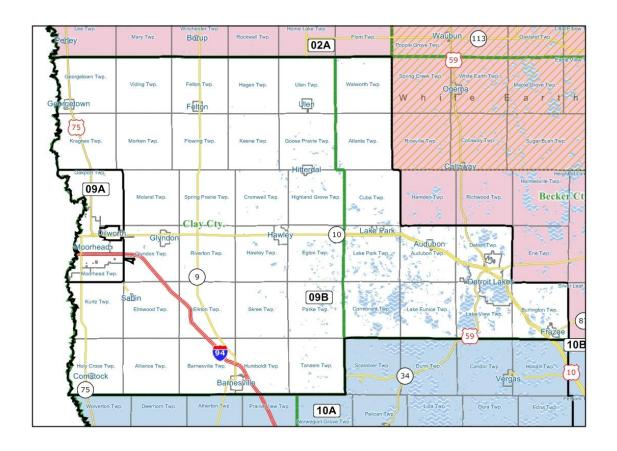
Counties: All within St. Louis county.

Cities: Duluth (39,218) (Must be split into 3 at 86,265)

Communities of Interest: The following Duluth neighborhoods: all of Duluth Heights, Peadmont Heights, Lincoln Park, Denfeld, Oneota, Spirit Valley, Cody, Bayview Heights, Fairmount, Irving, Norton Park, Riverside, Smithville, Morgan Park, Gary-New Duluth, FonDuLac, and portions of Central Hillside and the Central Business District.

Senate District 08:

Communities of Interest: All Duluth neighborhoods but one are kept intact.



House District 09A:

Counties: All within Clay.

Cities: Entire city of Moorhead (38,065), Moorhead Township (169), and Oakport

Township (1797)

Communities of interest: The city of Moorhead plans to annex Oakport Township in the

next few years; therefore, it is important to keep them in the same district.

House District 09B:

Counties: Parts of Clay and Becker

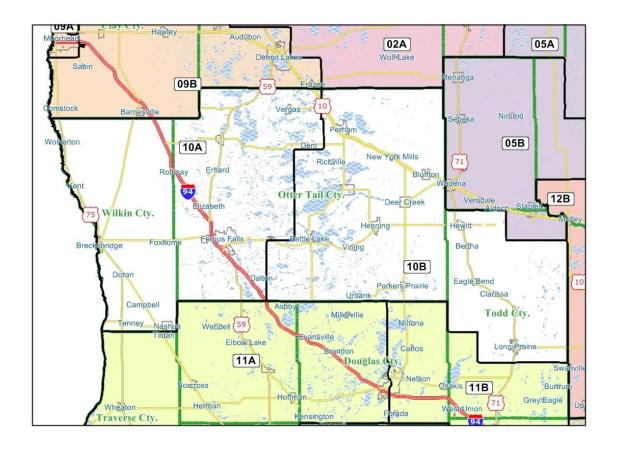
Cities: Detroit Lakes (8569), Dilworth (4024), Barnesville (2563), Hawley (2067) Communities of interest: Keeps the economic and transportation communities of

interest together along Highway 10 between Detroit Lakes and Moorhead.

Senate District 09:

Counties: Clay, part of Becker

Cities: Moorhead, Detroit Lakes, and Dilworth.



House District 10A:

Counties: All of Wilkin, Portion of Otter Tail county.

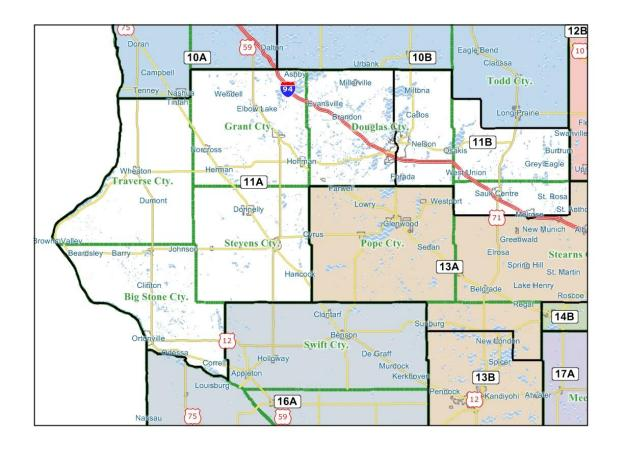
Cities: Fergus Falls (13,138), Breckenridge (3386), Pelican Rapids (2464)

House District 10B:

Counties: Portion of Otter Tail, Northern Todd **Cities:** Long Prairie (3458), Perham (2985)

Senate District 10:

Counties: All of Otter Tail and Wilkin, Portion of Todd



House District 11A:

Counties: All of Traverse, Big Stone, Grant, Stevens, Western portion of Douglas **Cities:** Morris (5286), La Grand TWP (4210), portion of Alexandria (2112), Ortonville (1916)

House District 11B:

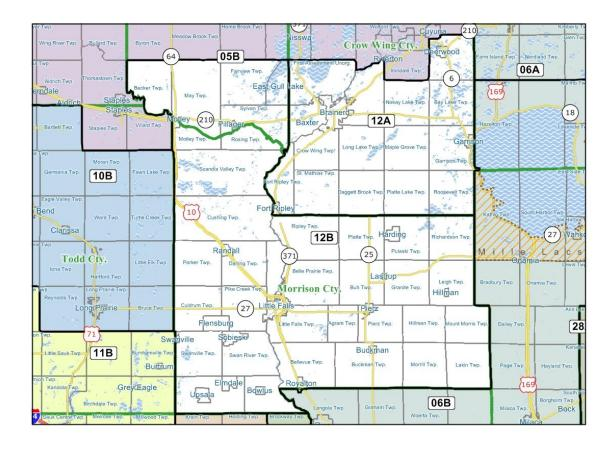
Counties: Eastern Douglas, Southern Todd, Northern Stearns

Cities: portion of Alexandria (8958), Sauk Centre (4317), Melrose (3598)

Split Cities: Alexandria. The city is split currently. Given the rapid decline of population along the state's western border, this split was necessary to keep the four counties whole in 11A.

Senate District 11:

Description: All of Traverse, Big Stone, Stevens, Grant, and Douglas with a portion of Todd and Stearns



House District 12A:

Counties: Southern Crow Wing

Cities: Brainerd (13,590), Baxter (7610), First Assessment (5424)

Communities of Interest: The Brainerd and Baxter lakes area is a community of interest that should be kept whole, but area population is too dense to expand outside of Crow

Wing county.

House District 12B:

Counties: All of Morrison, Southern Cass

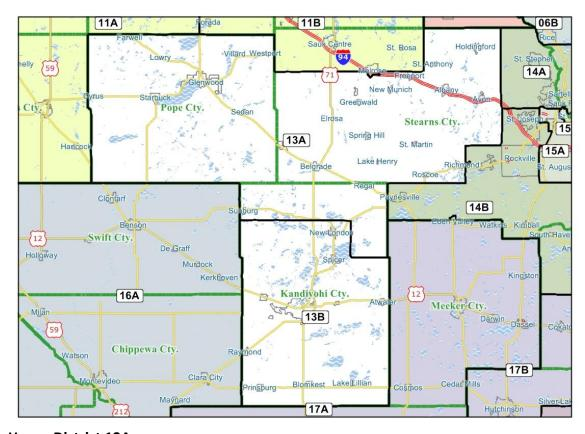
City: Little Falls (8343), Sylvan TWP (2702), Pierz (1393)

*Effort to keep Morrison County Whole.

Senate District 12:

All of Morrison, Southern Cass and Crow Wing

Community of Interest: The Fort Ripley area is the geographical center of this senate district, as is appropriate given its importance.



House District 13A:

Counties: All of Pope, Portions of Stearns and Northern Kandiyohi

Cities: Collegeville (3343), Glenwood (2564), Albany (2561)

House District 13B:

Counties: Majority of Kandiyohi

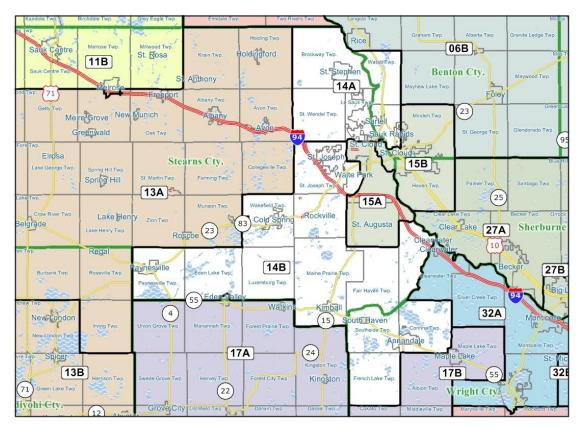
Cities: Willmar (19,610), Dovre TWP (2169)

Communities of Interest: The New London and Spicer school district is kept whole in

13B.

Senate District 13:

Counties: Kandiyohi, Pope, and Some of Stearns



House District 14A:

Counties: Portion of Stearns and Benton

Cities: Sartell (15,876), Sauk Rapids (12,773), Watab TWP (3093)

Communities of Interest: The Hippert plan keeps Sartell whole across county lines.

House District 14B:

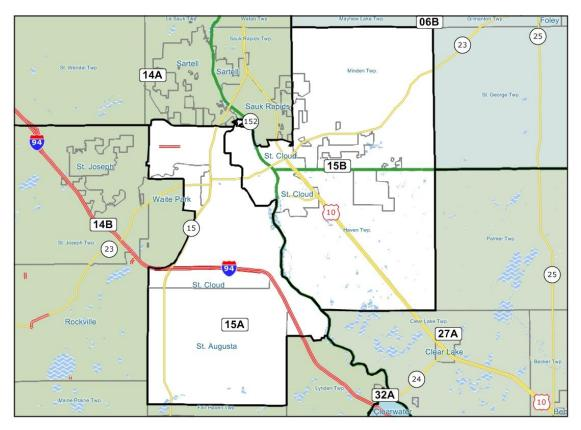
Counties: Southern Stearns, Northern Meeker

Cities: St. Joseph (6534), Cold Spring (4025), Annandale (3228), Rockville (2448),

Paynesville (2432)

Senate District 14:

Counties: Portions of Benton/Stearns/Meeker



House District 15A:

Counties: Portion of Stearns

Cities: Portions of St. Cloud (30,723) and Waite Park (5637), St. Augusta (3317)

House District 15B:

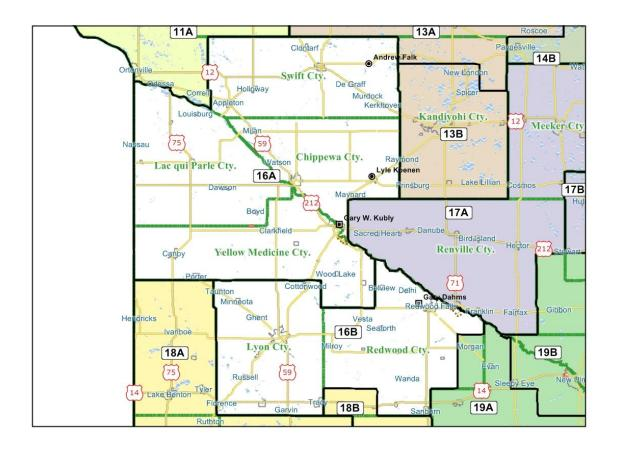
Counties: Portions of Stearns/Benton/Sherburne

Cities: portion of St. Cloud (35,119)

Communities of Interest: The entire St. Cloud State campus.

Senate District 15:

All of St. Cloud and St. Augusta, surrounding Townships of Minden and Haven



House District 16A:

Counties: Full counties of Swift/Chippewa/Lac qui Parle/Yellow Medicine

Cities: Montevideo (5383), Benson (3240), Granite Falls (2897)

Pairing: This district is comprised of four whole counties and is the area of the largest decline in population in the entire state, resulting in a pairing of Lyle Koenen (DFL) and

Andrew Falk (DFL).

House District 16B:

Counties: All of Lyon, Majority of Redwood **Cities:** Marshall (13,680), Redwood Falls (5254)

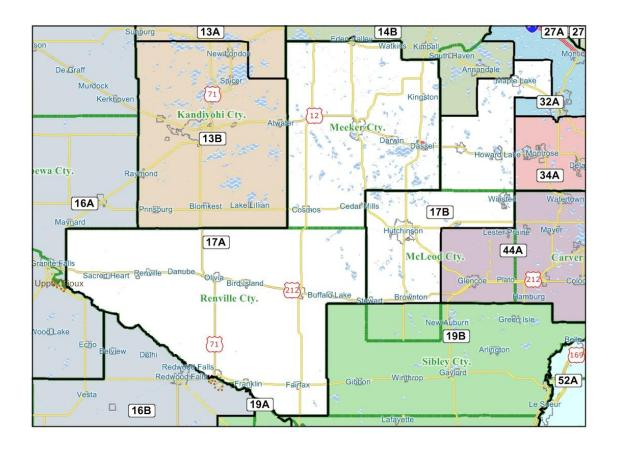
Senate District 16:

Counties: All of Swift/Chippewa/Lac qui Parle/Yellow Medicine/Lyon; Portion of

Redwood

Pairing: The area with swift decline in population results in a pairing of Gary Kubly (DFL)

and Gary Dahms (GOP).



House District 17A:

Counties: All of Meeker and Renville; small portion of Stearns

Cities: Litchfield (6726), Olivia (2484), Dassel (1469)

House District 17B:

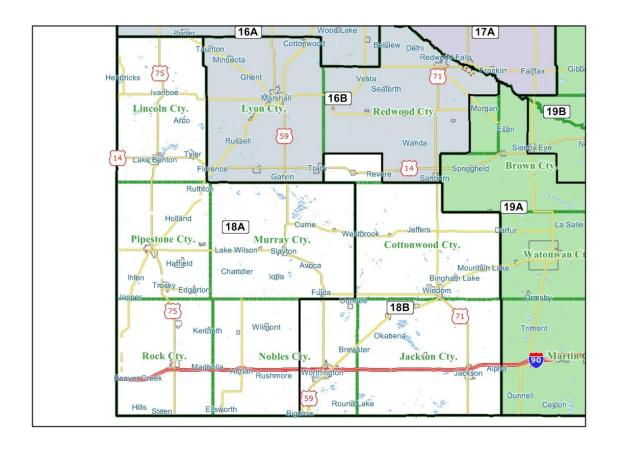
Counties: Portions of McLeod/Wright

Cities: Hutchinson (14,178), Cokato (2694), Winsted (2355), Maple Lake (2059)

Senate District 17:

Counties: All of Renville and Meeker, portions of McLeod and Wright

All Full Cities



House District 18A:

Counties: All of Lincoln, Pipestone, Rock, Murray and portion of Nobles

Cities: Luverne (4745), Pipestone (4317), Slayton (2153)

House District 18B:

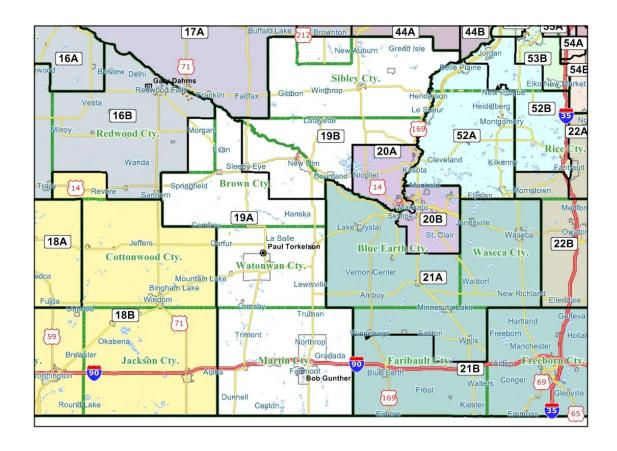
Counties: Cottonwood/Jackson; Eastern Nobles, Southern Redwood

Cities: Worthington (12,764), Windom (4646), Jackson (3299)

Senate District 18:

Description: All of Lincoln, Pipestone, Rock, Murray, Nobles, Jackson, Cottonwood;

portion of Redwood



House District 19A:

Counties: All of Martin/Watonwan, Portion of Brown/Redwood **Cities:** Fairmont (10,666), St. James (4605), Madelia (2308)

Pairing: This area that has seen significant decline in population, which results in a

pairing of Bob Gunther (GOP) and Paul Torkelson (GOP).

House District 19B:

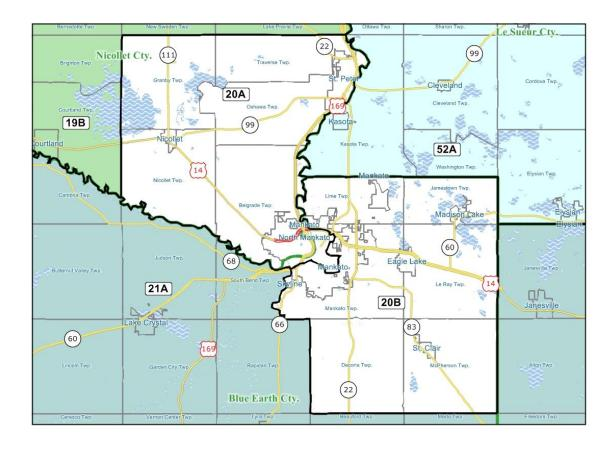
Counties: All of Sibley, Southern McLeod, Northern Nicollet, Northern Brown

Cities: New Ulm (13,522), Sleepy Eye (3599), Gaylord (2305)

Senate District 19:

Counties: Consists of all of Sibley/Brown/Watonwan/Martin, portions of

McLeod/Nicollet/Redwood



House District 20A:

Counties: southern Nicollet, portion of Blue Earth

Cities: North Mankato (13,394), St. Peter (11,196), portion of Mankato (10,872)

Mankato Neighborhood Associations: Includes all of Washington Park and Tourtellotte

Park

House District 20B:

Counties: Portion of northern Blue Earth

Cities: Portion of Mankato (28,433), all of Eagle Lake (2422)

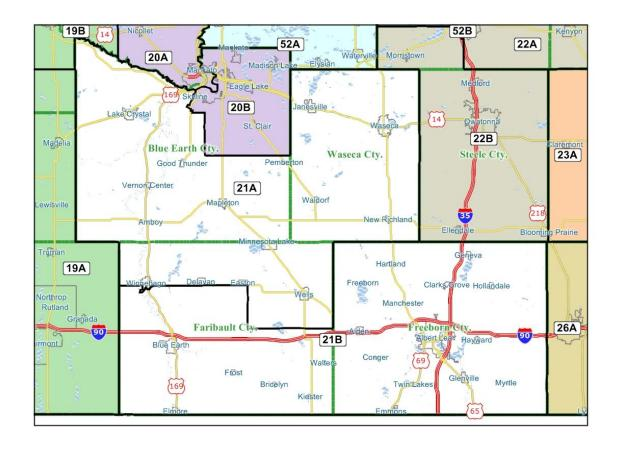
Mankato Neighborhood Associations: Includes all of Lincoln Park (as well as Lincoln

Park Historic District) and Highland Park

Senate District 20:

Counties: southern Nicollet, northern Blue Earth

Cities: All of St. Peter, North Mankato, Mankato, Eagle Lake



House District 21A:

Counties: All of Waseca, portions of Blue Earth/Faribault

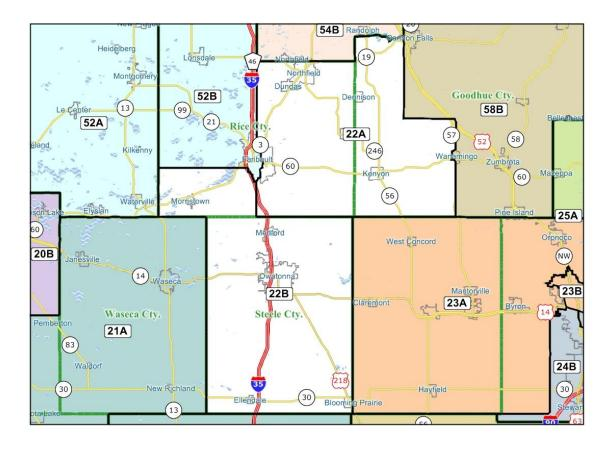
Cities: Waseca (9410), Lake Crystal (2549)

House District 21B:

Counties: All of Freeborn, southern Faribault **Cities:** Albert Lea (18,016), Blue Earth (3353)

Senate District 21:

Description: All of Waseca/Faribault/Freeborn, portion of Blue Earth



House District 22A:

Counties: eastern Rice; southwest Goodhue

Largest Cities: Northfield (18,860), eastern Faribault (7529)

Split Cities: Faribault is only one of two cities to be split outside the 11 county metro area that could be kept whole. The other is Alexandria. Faribault however is the only one not kept whole in the Senate area. The decision was made to split the city rather than split the county of Le Sueur.

House District 22B:

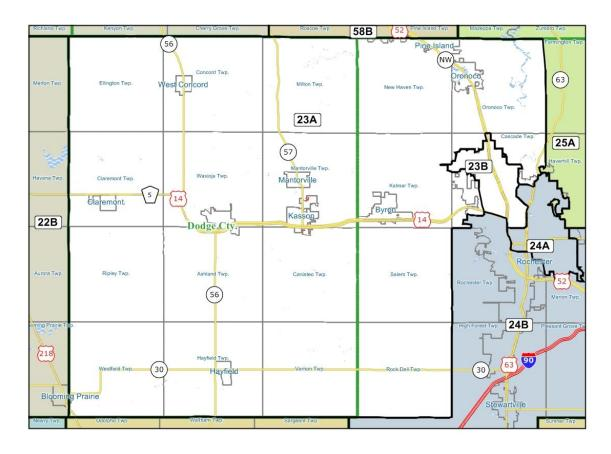
Counties: All of Steele, southwestern Rice

Largest Cities: Owatonna (25,599), Blooming Prairie (1996)

Senate District 22:

Description: Compact District of Steele County, Portions of Rice/Goodhue; community

of interest between Northfield, Faribault, Owatonna together.



House District 23A:

Counties: All of Dodge, portion of Olmsted

Cities: All of Kasson (5931), all of Byron (4914), a portion of Rochester (3593), all of

Cascade TWP (2815), all of Dodge Center (2670)

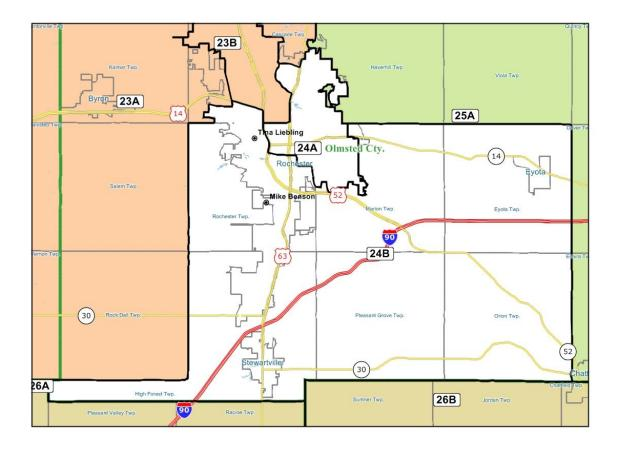
House District 23B:

Counties: Eastern Winona County **Cities:** Portion of Rochester (39,591)

Senate District 23:

Description: Consists of portions of central and northern Rochester, Cascade Township

and all of Dodge County



House District 24A:

Counties: Within Olmsted

Cities: Portion of Rochester (39,972)

House District 24B: Pairing: Mike Benson (GOP) and Tina Liebling (DFL)

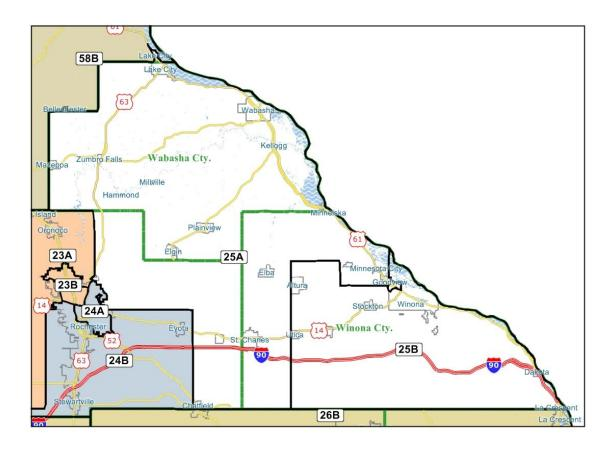
Counties: eastern Winona County

Cities: Portion of Rochester (23,533), all of Stewartville (5916), Marion TWP (3653) **Pairing**: Because of odd annexation and significant growth in Rochester resulted in the

pairing of Mike Benson (GOP) and Tina Liebling (DFL),

Senate District 24:

Description: Consists of much of central and southern Rochester, all of Stewartville, and surrounding townships



House District 25A:

Counties: all of Wabasha, eastern Olmsted, western Winona, small portion of Goodhue

Cities: Lake City (5063), Goodview (4036), St. Charles (3735), Plainview (3340)

Communities of Interest: The communities along Highway 61 and the river in Wabasha and Winona County have much in common. We also were able to keep the entire city of Lake City whole as requested by the mayor in the Mankato public hearing.

House District 25B:

Counties: Eastern Winona County

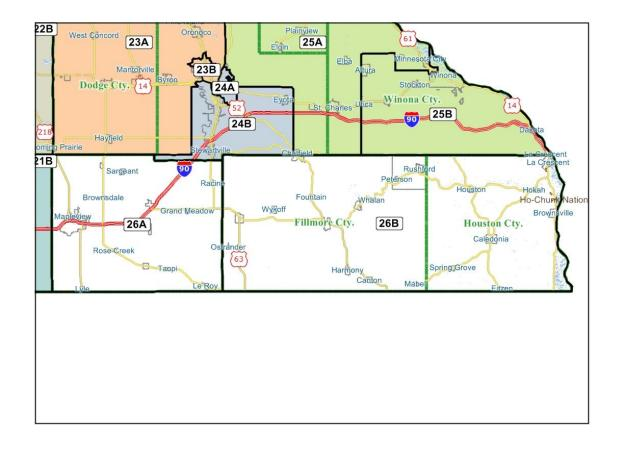
Cities: Winona (27,592)

Communities of interest: Both St. Mary's and Winona State University campuses reside

in this house district.

Senate District 25:

Description: Very compact district consisting of all of Wabasha and Winona Counties, with a portion of Olmsted and Goodhue



House District 26A: Counties: All of Mower

Largest Cities: Austin (24,718)

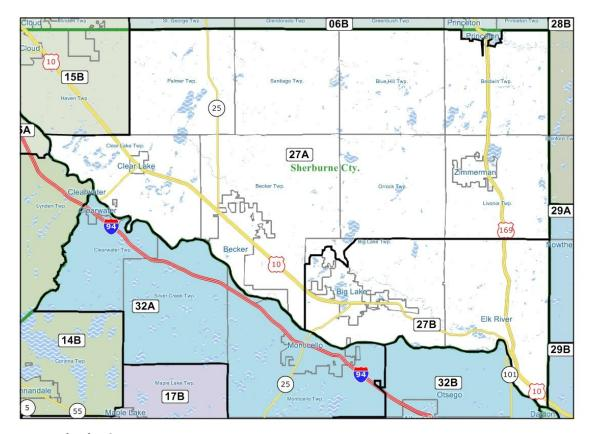
House District 26B:

Counties: All of Houston and Fillmore

Largest Cities: La Crescent (4830), Caledonia (2868), Spring Valley (2479)

Senate District 26:

Description: Three whole counties, border communities, very compact



House District 27A:

Counties: All contained in Sherburne

Cities: Baldwin TWP (6739), Livonia TWP (5951), Zimmerman (5228), Becker (4538)

Notes: High Growth area and dense population area

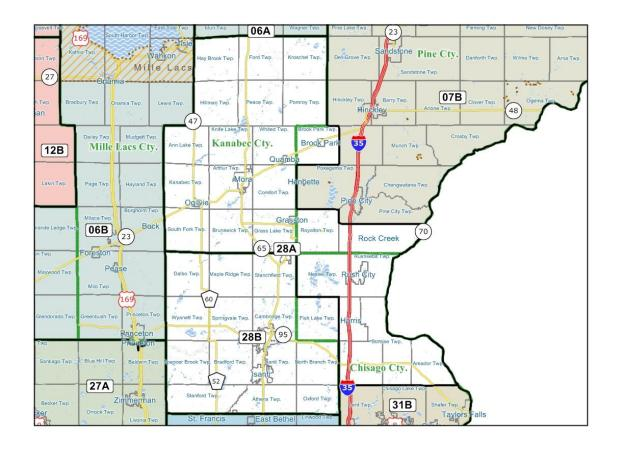
House District 27B:

Counties: Contained within Sherburne **Cities:** Big Lake (10,060); Elk River (22,974)

Notes: One of the most compact districts on the map

Senate District 27:

Description: Majority of Sherburne, very compact



House District 28A:

Counties: All of Kanabec; southwestern Pine; northern Chisago **Cities:** North Branch (10,125), Mora (3571), Rush City (3079)

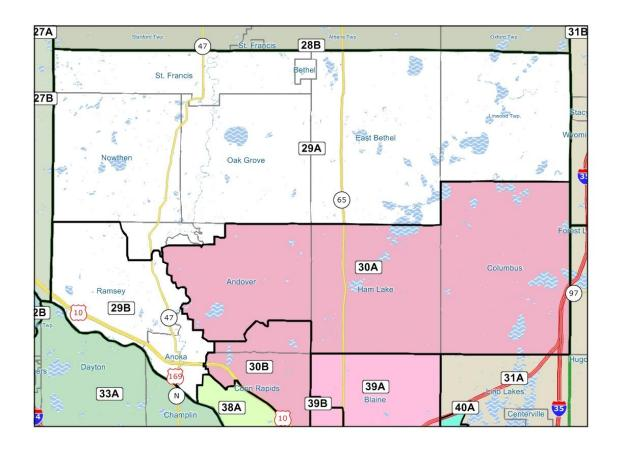
House District 28B:

Counties: All of Isanti; portion of Chisago

Cities: Cambridge (8111), Isanti (5251), Bradford TWP (3380)

Senate District 28:

Description: All of Kanabec and Isanti Counties; northern Chisago



House District 29A:

Counties: northern Anoka

Largest Cities: East Bethel (11,626), Oak Grove (8031), St. Francis (7218)

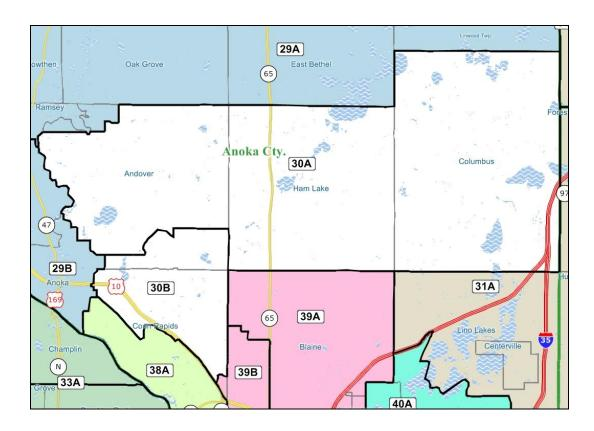
House District 29B:

Counties: Contained within Anoka

Largest Cities: Majority of Ramsey (22,059); all of Anoka (17,142)

Senate District 29:

Description: Contained within Anoka County



House District 30A:

Counties: Contained within Anoka

Largest Cities: Ham Lake (15,296), majority of Andover (20,024)

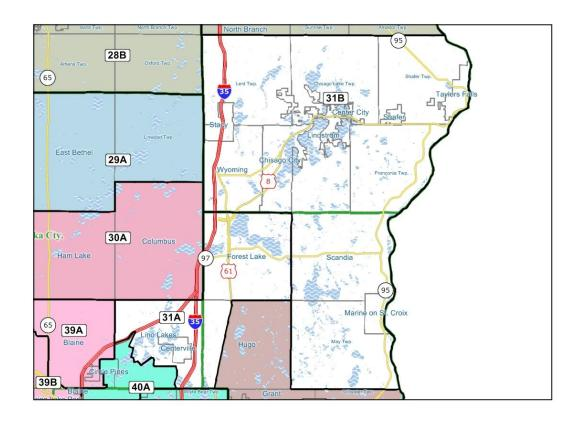
House District 30B:

Counties: Contained within Anoka

Largest Cities: portion of Coon Rapids (29,325), portion of Andover (9891)

Senate District 30:

Description: Contained within Anoka County



House District 31A:

Counties: northern Washington; southern Anoka

Largest Cities: Forest Lake (18,375), Centerville (3792), portion of Lino Lakes (10,853),

the portion of Hugo (6770) west of Highway 61

House District 31B:

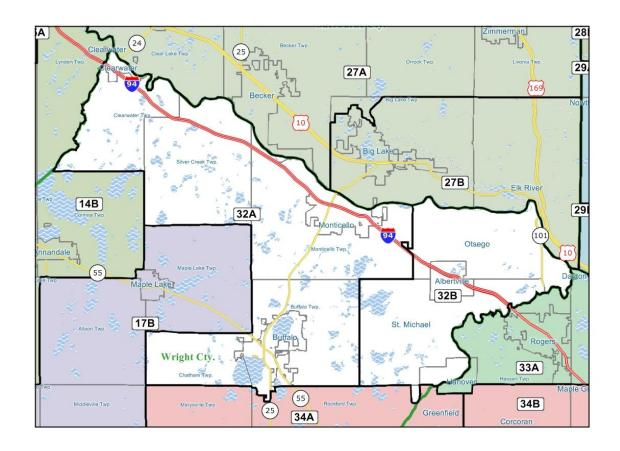
Counties: southern Chisago; northeastern Washington

Largest Cities: Wyoming (7791), Chisago City (4967), Lindstrom (4442)

Senate District 31:

Description: Consists of southern Chisago County; northern Washington County;

southeastern Anoka County



House District 32A:

Counties: Portion of Wright

Largest Cities: Buffalo (15453), Monticello (12,759)

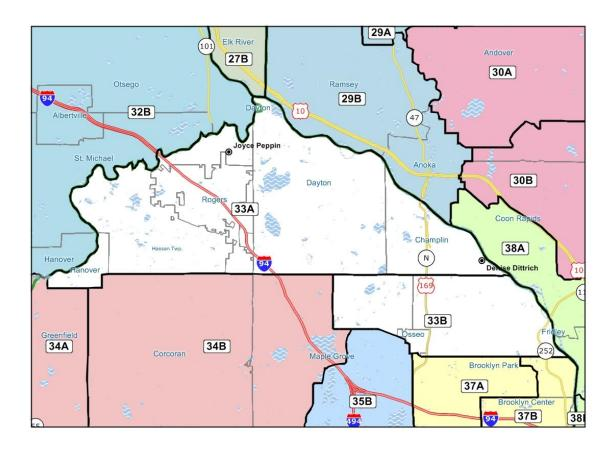
House District 32B: Open Seat **Counties:** northeastern Wright

Largest Cities: St. Michael (16399), Albertville (7044), Otsego (13,571), Hanover (2329)

Senate District 32:

Description: Consists of St. Michael/Otsego/Albertville/Monticello/Buffalo, and

surrounding townships in northern Wright County



House District 33A:

Counties: northern Hennepin

Largest Cities: Champlin (23,089), Rogers (8597), Dayton (4617)

Pairing: Avoiding crossing the Mississippi river and keeping all of these cities whole

results in the pairing of Joyce Peppin (GOP) and Denise Dittrich (DFL).

House District 33B:

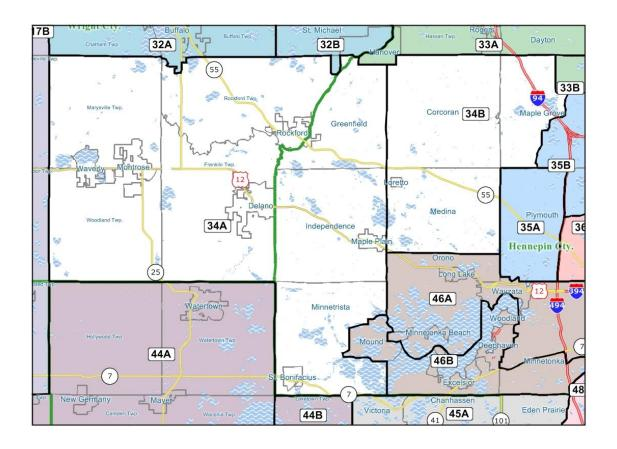
Counties: Contained within Hennepin

Largest Cities: northeastern Maple Grove (10,169), the portion of Brooklyn Park north of

85th Ave. North (26,819), all of Osseo (2430)

Senate District 33:

Description: northern Hennepin



House District 34A:

Counties: southeastern Wright; western Hennepin

Largest Cities: Minnetrista (6384), Delano (5464), Rockford (4316)

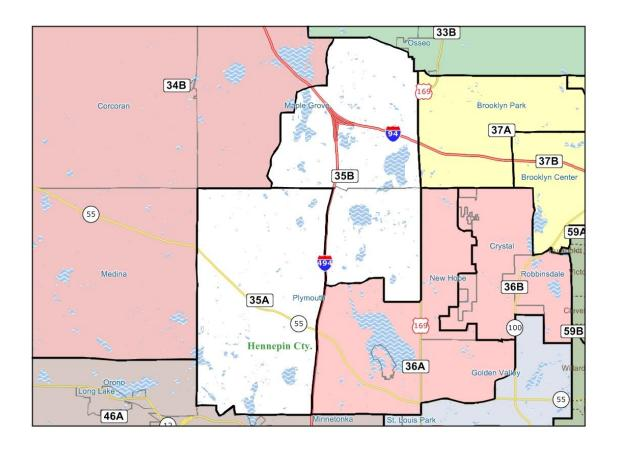
House District 34B:

Counties: Contained within Hennepin

Largest Cities: western Maple Grove (28,842) Corcoran (5379), Medina (4892)

Senate District 34:

Description: Consists of southeastern Wright and western Hennepin Counties



House District 35A:

Counties: Contained within Hennepin

Largest Cities: the portion of Plymouth (39,882) west of Interstate 494

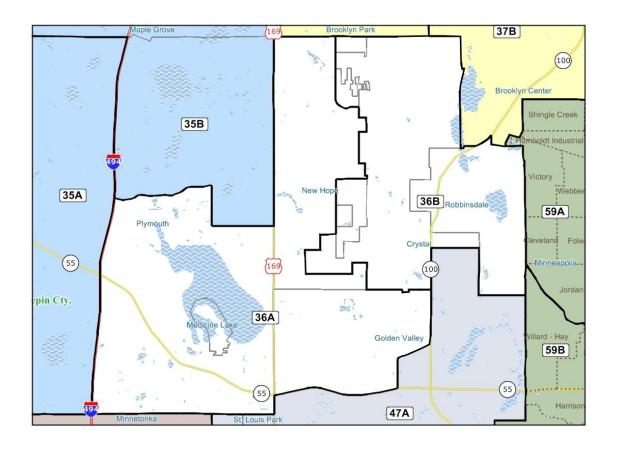
House District 35B:

Counties: Contained within Hennepin

Largest Cities: southeastern Maple Grove (22,556), northeastern Plymouth (17,229)

Senate District 35:

Description: Consists of northern and western Plymouth and southeastern Maple Grove



House District 36A:

Counties: Contained within Hennepin

Largest Cities: southeastern Plymouth including Medicine Lake (13,836), majority of

New Hope (16,552), northwestern Golden Valley (9,561)

House District 36B:

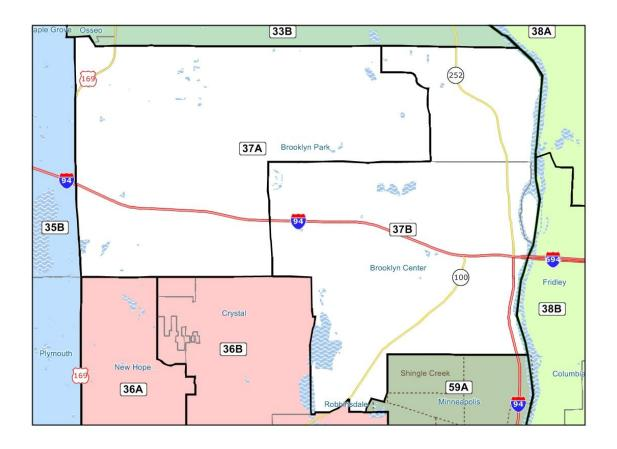
Counties: Contained within Hennepin

Largest Cities: All of Robbinsdale (13,953), all of Crystal (22,151), portion of New Hope

(3787)

Senate District 36:

Description: Consists of all of New Hope/Crystal/Robbinsdale; northwestern Golden Valley, southeastern Plymouth and Medicine Lake



House District 37A:

Counties: Contained within Hennepin

Largest Cities: southwestern Brooklyn Park (39,690)

House District 37B:

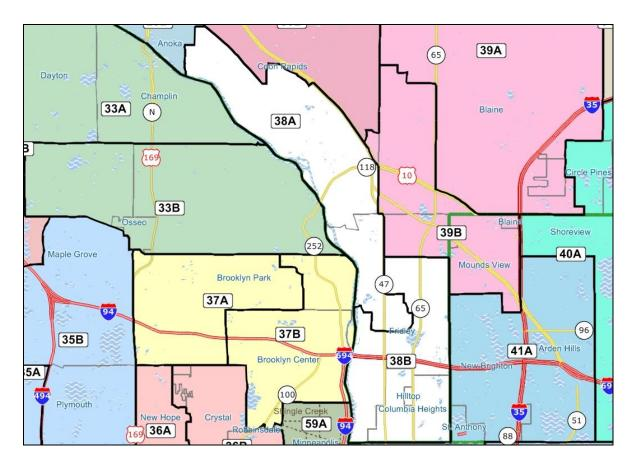
Counties: Contained within Hennepin

Largest Cities: All of Brooklyn Center (30,104), southeastern Brooklyn Park (9,272)

Senate District 37:

Description: Consists of all of Brooklyn Center, and the portion of Brooklyn Park south

of 85th Ave. North



House District 38A:

Counties: southern Anoka

Largest Cities: southern Coon Rapids (31,044), northern Fridley (8194)

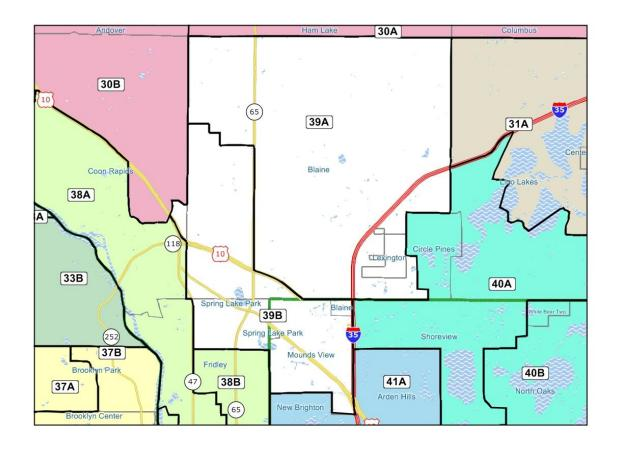
House District 38B:

Counties: southern Anoka

Largest Cities: All of Columbia Heights (19,496), majority of Fridley (19,014)

Senate District 38:

Description: Consists of all of Fridley, Columbia Heights, and southern Coon Rapids



House District 39A:

Counties: southern Anoka

Largest Cities: Majority of Blaine (37,627), all of Lexington (2049)

House District 39B:

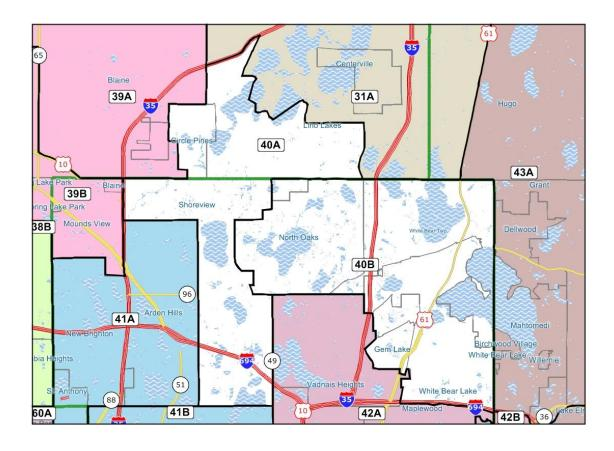
Counties: southern Anoka

Largest Cities: Portion of Blaine (19,559), all of Mounds View (12,155), all of Spring Lake

Park (6412)

Senate District 39:

Description: Consists of the Cities of Blaine/Lexington/Spring Lake Park/Mounds View, and a small portion of Coon Rapids



House District 40A:

Counties: Portions of southern Anoka and northern Ramsey

Largest Cities: southwestern Lino Lakes (9363), all of Circle Pines (4918), all of

Shoreview (25,043)

House District 40B:

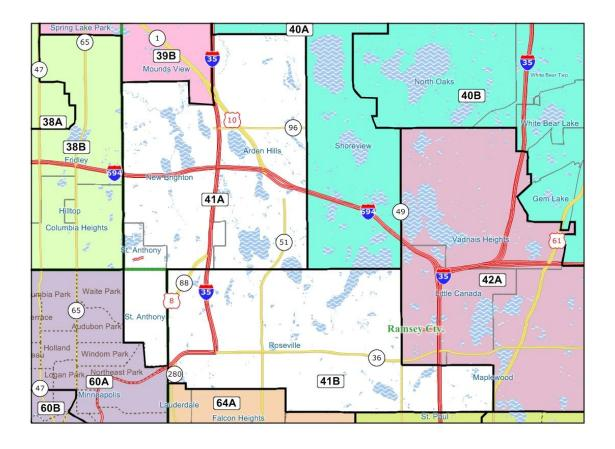
Counties: northeastern Ramsey

Largest Cities: All of White Bear Lake (23,394), all of White Bear Township (10,949), all

of North Oaks (4469)

Senate District 40:

Description: Consists of the entire Cities of White Bear Lake/North Oaks/Shoreview/Circle Pines/Gem Lake; the entire township of White Bear; the southwestern portion of Lino Lakes



House District 41A:

Counties: Portions of Ramsey/Hennepin

Largest Cities: All of Arden Hills (9552), all of New Brighton (21,456), all of St. Anthony

(5156)

House District 41B:

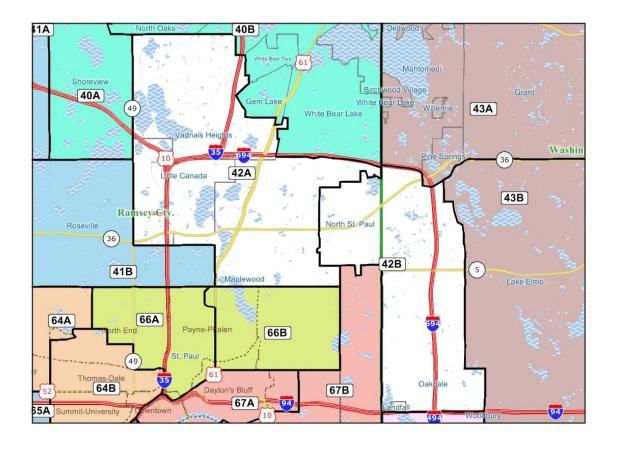
Counties: Portion of Ramsey

Largest Cities: All of Roseville (33,660), a portion of western Maplewood (5853)

Senate District 41:

Description: Consists of the entire Cities of New Brighton/Arden Hills/St.

Anthony/Roseville; a portion of western Maplewood



House District 42A:

Counties: Portions of Ramsey

Largest Cities: All of Vadnais Heights (12,302), all of Little Canada (9773), a portion of

Maplewood (17,642)

House District 42B:

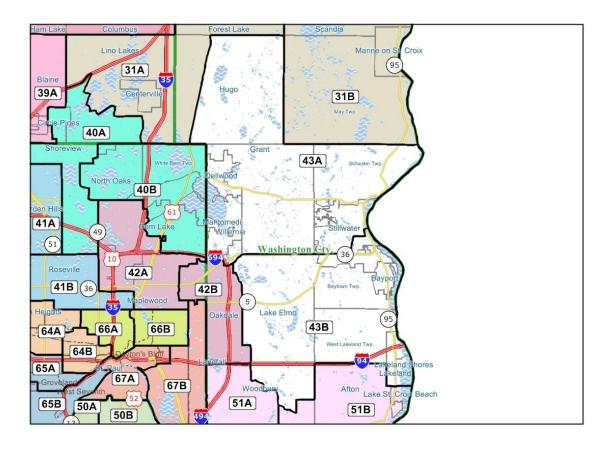
Counties: Portions of Ramsey/Washington

Largest Cities: All of North St. Paul (11,460), all of Oakdale (27,378)

Senate District 42:

Description: Consists of the entire Cities of Vadnais Heights/Little Canada/North St.

Paul/Oakdale/Landfall, and a portion of Maplewood



House District 43A:

Counties: Contained within Washington

Largest Cities: All of Mahtomedi (7676), the portion of Hugo east of Highway 61 (6562),

the majority of Stillwater (15,388)

House District 43B:

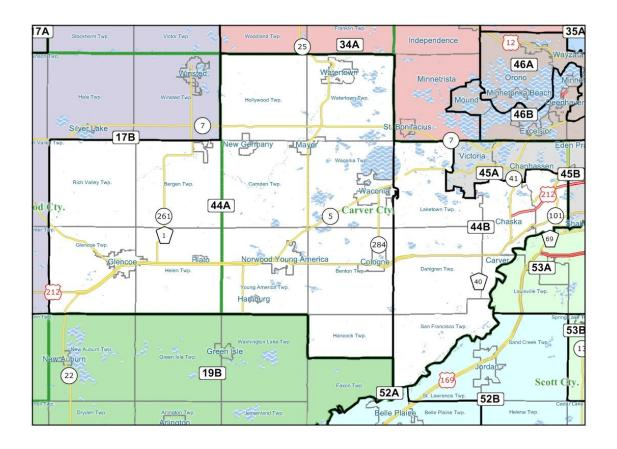
Counties: Contained within Washington

Largest Cities: All of Lake Elmo (8069), all of Oak Park Heights (4339), southeastern

portion of Stillwater (2837), northeastern Woodbury (15,698)

Senate District 43:

Description: Consists of the entire Cities of Mahtomedi/Stillwater/Lake Elmo/Oak Park Heights/Bayport, eastern Hugo, and northeastern Woodbury



House District 44A:

Counties: eastern McLeod, western Carver

Largest Cities: Waconia (10,697), Glencoe (5631), Watertown (4205)

House District 44B:

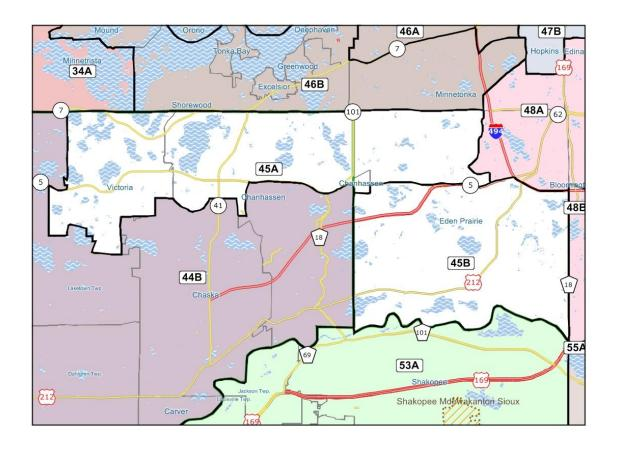
Counties: eastern Carver

Largest Cities: All of Chaska (23,779), southern Chanhassen (7818), surrounding

townships

Senate District 44:

Description: Consists of the majority of Carver County; eastern McLeod County



House District 45A:

Counties: northeastern Carver; portion of southwestern Hennepin

Largest Cities: All of Victoria (7345), northern Chanhassen (15,134), northwestern Eden

Prairie (16,743)

House District 45B:

Counties: southern Hennepin

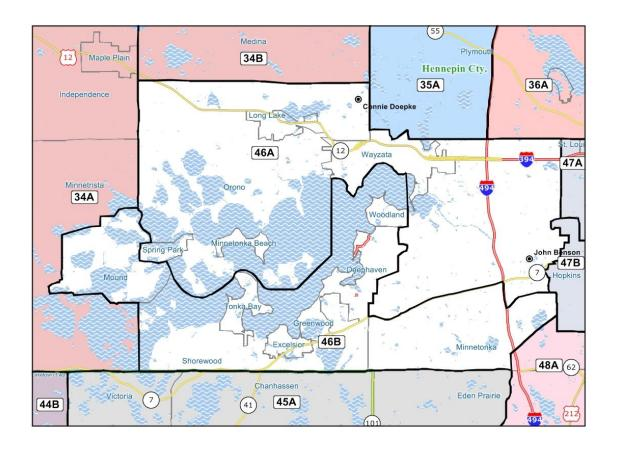
Largest Cities: The portion of Eden Prairie (39,688) south of Interstate 494 and Highway

5

Senate District 45:

Description: Consists of a majority of Eden Prairie, a portion of Chanhassen, all of Victoria

45



House District 46A:

Counties: Contained within Hennepin

Largest Cities: northern and central Minnetonka (24,751), all of Orono (7437), all of

Wayzata (3688)

Pairing: Keeping all of the lakes area community of interest in one district, apart from St. Louis Park and Hopkins, results in the pairing of Connie Doepke (GOP) and John Benson (DFL).

House District 46B:

Counties: Contained within Hennepin

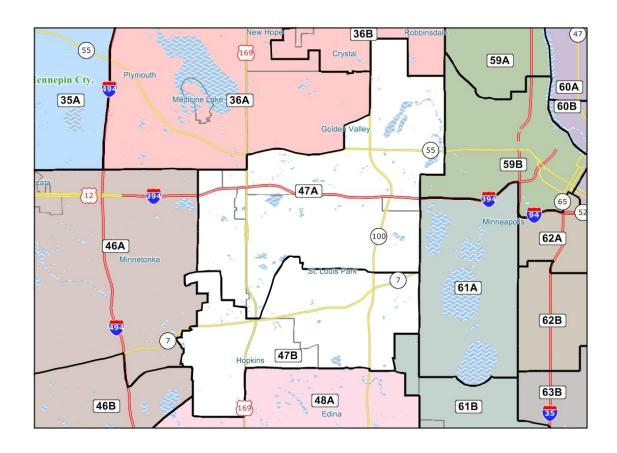
Largest Cities: Portion of southern Minnetonka (14,968), all of Mound (9052), all of

Shorewood (7307), all of Deephaven (3642)

Senate District 46:

Description: Consists of the entire Cities of Mound/Shorewood/Orono/Long Lake/Wayzata/Woodland/Deephaven/Excelsior/Tonka Bay/Greenwood; the majority of Minnetonka

Notes: The Minnetonka Lakes Area is kept whole within this Senate District.



House District 47A:

Counties: Contained within Hennepin

Largest Cities: southern/eastern Golden Valley (10,810), northern St. Louis Park

(22,871), northeastern Minnetonka (6298)

House District 47B:

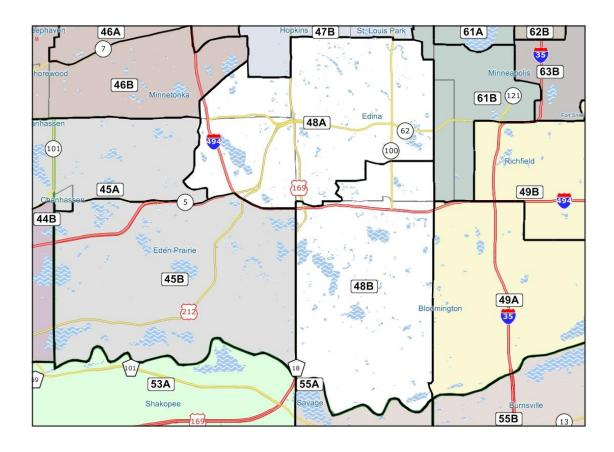
Counties: Contained within Hennepin

Largest Cities: All of Hopkins (17,591), southern St. Louis Park (22,379)

Senate District 47:

Description: Consists of the entire Cities of Hopkins/St. Louis Park; northeastern portion

of Minnetonka; southern and eastern Golden Valley



House District 48A:

Counties: southern Hennepin

Largest Cities: Majority of Edina (31,753), portion of Eden Prairie (4366), portion of

Minnetonka (3717)

House District 48B:

Counties: southern Hennepin

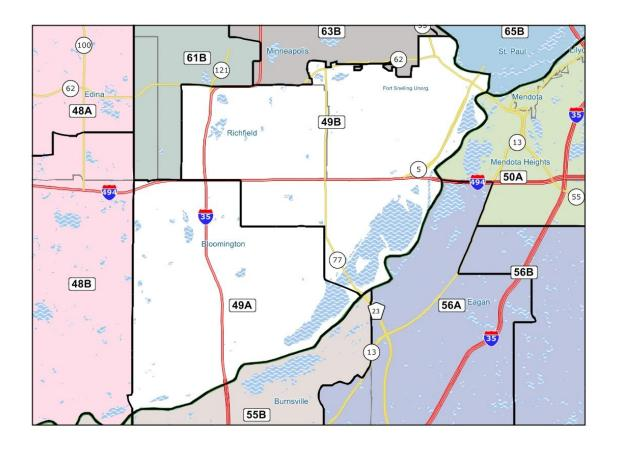
Largest Cities: All of Bloomington west of France Ave. S. (33,791), a portion of southern

Edina west of France Ave. S. (5760)

Senate District 48:

Description: Consists of the majority of Edina, and portions of Bloomington, Eden

Prairie, and Minnetonka



House District 49A:

Counties: southern Hennepin

Largest Cities: Portion of Bloomington (39,338)

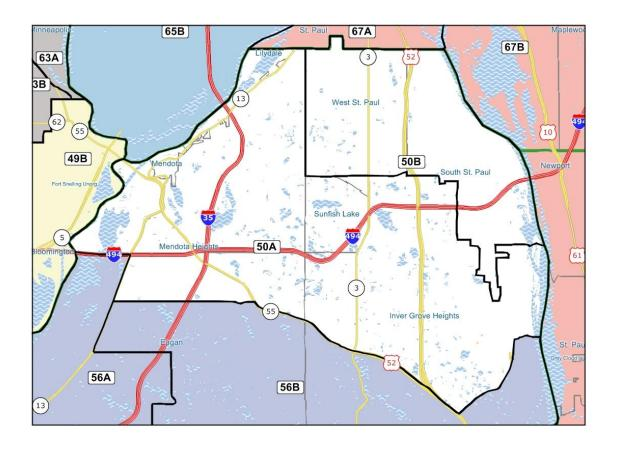
House District 49B:

Counties: southern Hennepin

Largest Cities: Majority of Richfield (29,780), northeastern Bloomington (9764)

Senate District 49:

Description: Consists of the majority of Bloomington, majority of Richfield



House District 50A:

Counties: northern Dakota

Largest Cities: All of Mendota Heights (11,071), northern Eagan (1252), northern Inver

Grove Heights (26,246)

House District 50B:

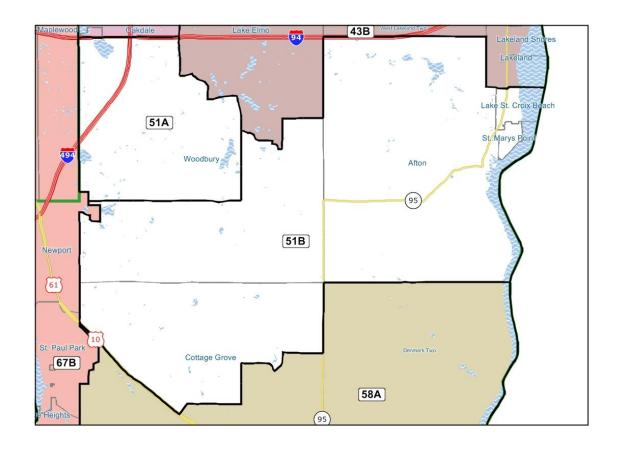
Counties: northern Dakota

Largest Cities: All of West St. Paul (19,540), all of South St. Paul (20,160)

Senate District 50:

Description: Consists of the entire Cities of Mendota Heights, Mendota, Lilydale, West

St. Paul and South St. Paul; northern Eagan; northern Inver Grove Heights



House District 51A:

Counties: Contained within Washington

Largest Cities: northwestern Woodbury (39,289)

House District 51B:

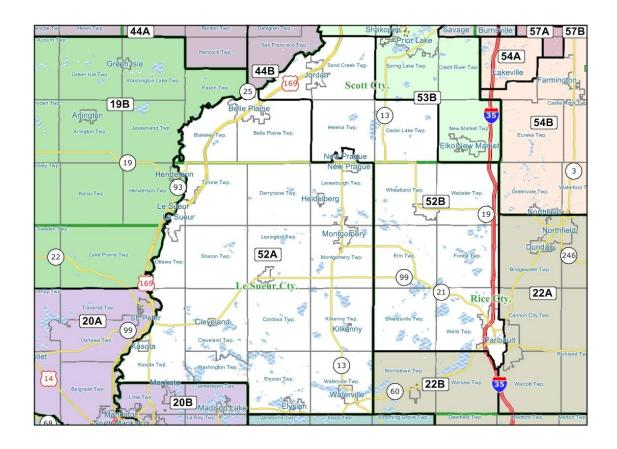
Counties: Contained within Washington

Largest Cities: southeastern Woodbury (9811), northern Cottage Grove (25,384)

Senate District 51:

Description: Consists of majority of Woodbury, majority of Cottage Grove, all of Afton

Township, all of Lake St. Croix Beach/St. Mary's Point



House District 52A:

Counties: All of Le Sueur, southeastern Scott

Largest Cities: New Prague (7321), Belle Plaine (6661), Le Sueur (4048), Montgomery

(2956)

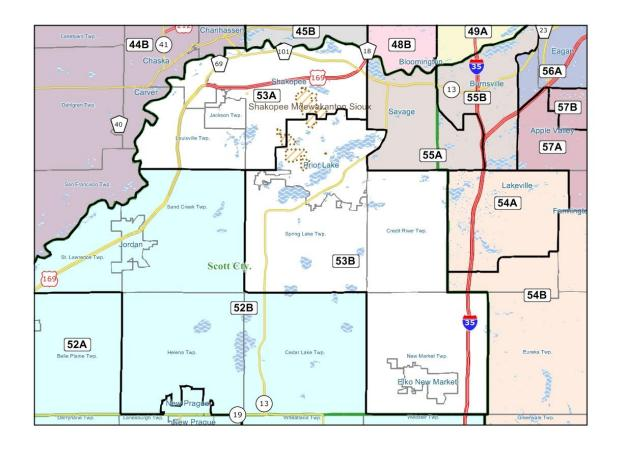
House District 52B:

Counties: Portion of western Rice, portion of southern Scott

Largest Cities: western portion of Faribault (15,823), Jordan (5470), Lonsdale (3674)

Senate District 52:

Description: Consists of all of Le Sueur County, southern portion of Scott County, western Rice County, including the majority of the City of Faribault



House District 53A:

Counties: northern Scott

Largest Cities: All of Shakopee (37,076), and surrounding townships of Jackson (1464)

and Louisville (1266)

House District 53B:

Counties: Portion of central and southeastern Scott

Largest Cities: all of Prior Lake (22,796), Credit River Township (5096), Elko New Market

(4110), Spring Lake Township (3631), Elko Township (3440)

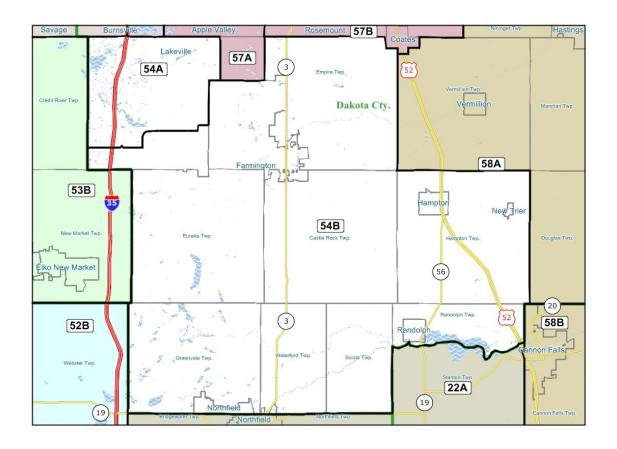
Notes: This is one of three districts outside the one percent deviation (-1.29%). High

growth area.

Senate District 53:

Description: Consists of the Cities of Shakopee/Prior Lake/Elko New Market, and

surrounding townships



House District 54A:

Counties: Portion western Dakota

Largest Cities: Majority of Lakeville (39,935)

House District 54B:

Counties: Southwestern Dakota

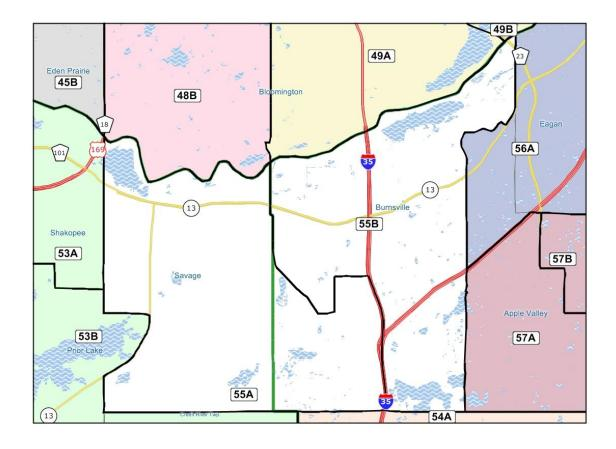
Largest Cities: All of Farmington (21,086), portion of southern Lakeville (7964), all of

Empire Township (2444)

Senate District 54:

Description: Consists of the City of Farmington, the majority of Lakeville, and

surrounding townships to the south



House District 55A:

Counties: Portion of northeastern Scott, portion of northwestern Dakota **Largest Cities:** all of Savage (26,911), southwestern Burnsville (12,759)

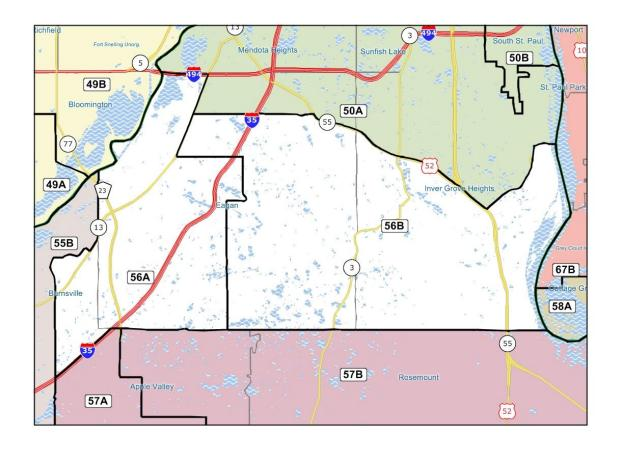
Notes: High growth area

House District 55B:

Counties: Portion of northwestern Dakota **Largest Cities:** majority of Burnsville (39,291)

Senate District 55:

Description: Consists of all of Savage, and the majority of Burnsville



House District 56A:

Counties: Portion of northern Dakota

Largest Cities: western Eagan (31,036), portion of northeastern Burnsville (8256)

House District 56B:

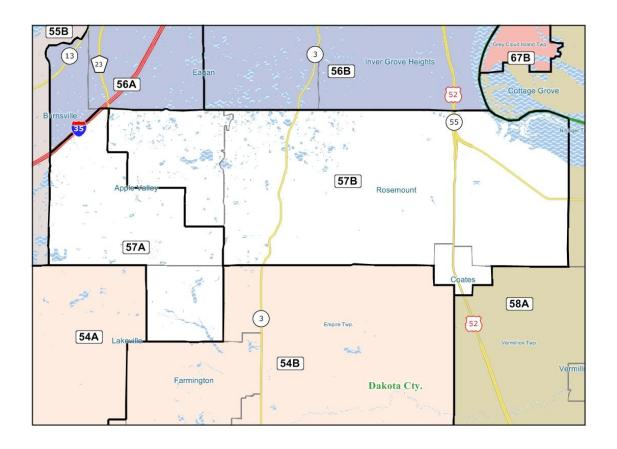
Counties: Portion of northern Dakota

Largest Cities: eastern Eagan (31,918), southern Inver Grove Heights (7634)

Senate District 56:

Description: Consists of the majority of Eagan and portions of Burnsville and Inver Grove

Heights



House District 57A:

Counties: Portion of central Dakota

Largest Cities: Majority of Apple Valley (31,257), northeastern Lakeville (8055)

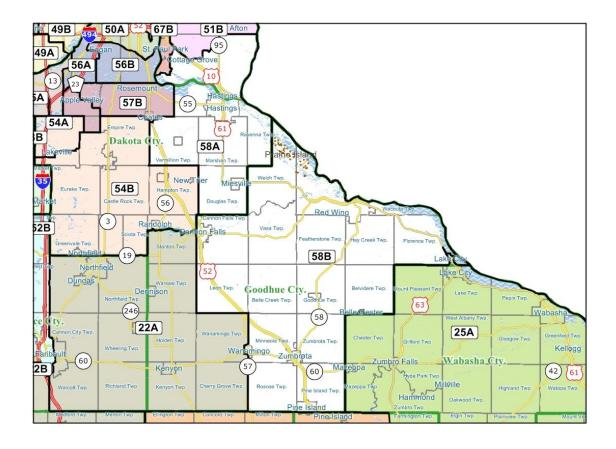
House District 57B:

Counties: Portion of central Dakota

Largest Cities: All of Rosemount (21,874), northeastern Apple Valley (17,827)

Senate District 57:

Description: Consists of all of Rosemount, all of Apple Valley and a portion of Lakeville



House District 58A:

Counties: Southern Washington, eastern Dakota

Largest Cities: Hastings (22,172), southern Cottage Grove (9205)

House District 58B:

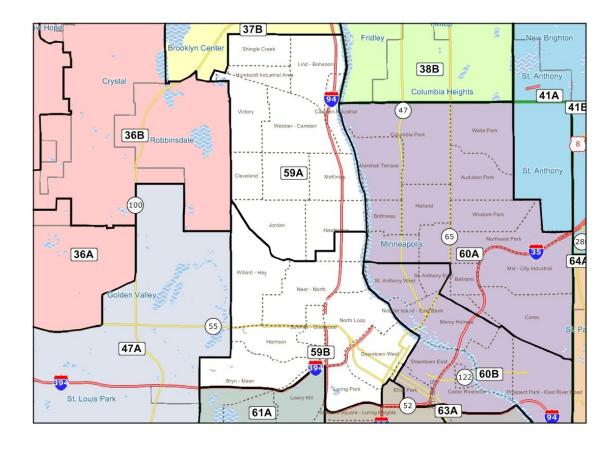
Counties: Majority of Goodhue

Largest Cities: All of Redwing (16,459), Cannon Falls (4083) and Zumbrota (3252)

Senate District 58:

Description: Consists of southern Washington County, eastern Dakota County and the

majority of Goodhue County



House District 59A:

City/County: Minneapolis; within Hennepin

Neighborhoods: Shingle Creek, Lind-Bohanon, Humboldt Industrial Area, Camden Industrial Area, Webber-Camden, Victory, Cleveland, Folwell, McKinley, Jordon; portion of Hawthorne

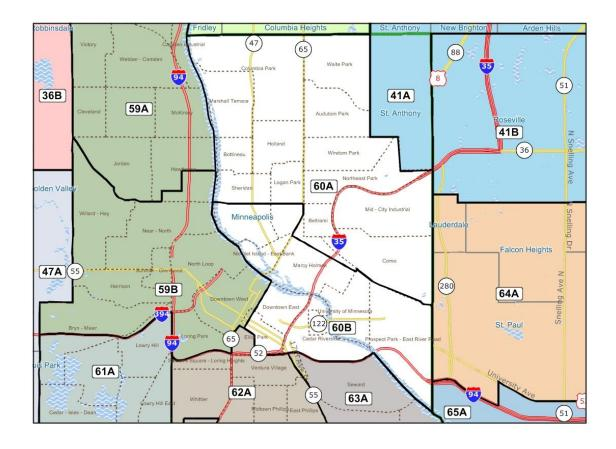
House District 59B:

City/County: Minneapolis; within Hennepin

Neighborhoods: Willard-Hay, Near North, Harrison, Sumner-Glenwood, North Loop, Downtown West; Loring Park; portion of Elliot Park; portion of Bryn Mawr; portion of Hawthorne

Senate District 59:

Description: Consists of Minneapolis neighborhoods west of the Mississippi, north of Interstates 394 and 94, including Loring Park, Downtown West, and a small portion of Elliot Park



House District 60A:

City/County: Minneapolis; within Hennepin

Neighborhoods: Columbia Park, Marshall Terrace, Waite Park, Audubon Park, Bottineau,

Holland, Sheridan, Beltrami, Logan Park, Windom Park, Northeast Park, Mid-City

Industrial, Como; portion of Marcy-Holmes

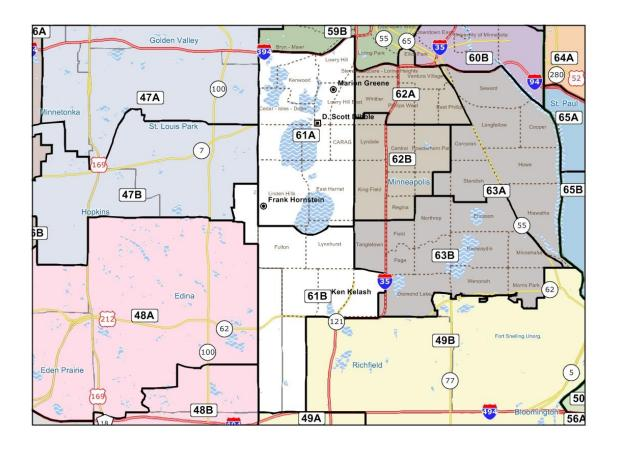
House District 60B:

City/County: Minneapolis; within Hennepin

Neighborhoods: St. Anthony West, St. Anthony East, Nicollet Island-East Bank, Downtown East, Cedar-Riverside, University of Minnesota; Prospect Park; portion of Elliot Park, portion of Marcy-Holmes

Senate District 60:

Description: Consists of all of Minneapolis that lies north and east of the Mississippi River, as well as the portion of Minneapolis on the West side of the River that contains the University of Minnesota-West Bank, Cedar-Riverside, and Downtown East neighborhoods, and much of Elliot Park



House District 61A:

City/County: Minneapolis; within Hennepin

Neighborhoods: Lowry Hill, Kenwood, East Isles, Cedar-Isles-Dean, West Calhoun, East Calhoun, CARAG, Linden Hills, East Harriet; Lowry Hill East; portion of Bryn-Mawr; portion of Lynnhurst

Pairing: The slow growth rate of population in the City of Minneapolis, along with preserving the chain of lakes community of interest, resulted in the pairing of Marion Greene (DFL) and Frank Hornstein (DFL).

House District 61B:

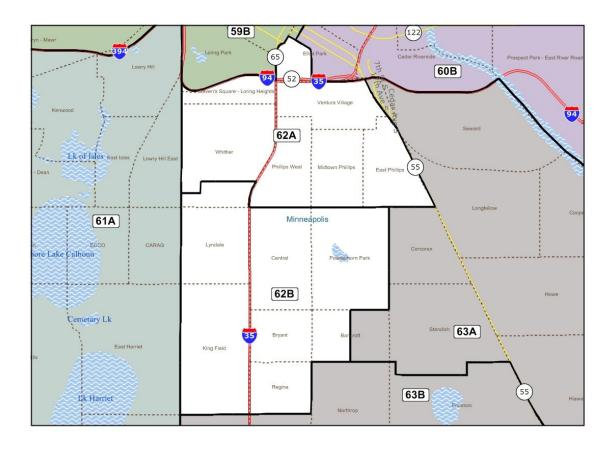
City/County: south Minneapolis (24,024); portion of Edina (10,428); portion of Richfield (5448); within Hennepin County

Neighborhoods (Minneapolis): Fulton, Armatage, Kenny, majority of Lynnhurst, majority of Windom

Senate District 61:

Description: Consists of the Chain of Lakes area in Minneapolis through South Minneapolis; western portion of Richfield; portions of eastern Edina

Notes: The slow growth rate of population in the City of Minneapolis, along with preserving the resulted in the pairing of Scott Dibble (DFL) and Ken Kelash (DFL).



House District 62A:

City/County: Minneapolis; within Hennepin

Neighborhoods: Ventura Village, East Phillips, Midtown Phillips, West Phillips, Steven's

Square-Loring Heights, portion of Elliot Park, majority of Whittier

House District 62B:

City/County: Minneapolis; within Hennepin

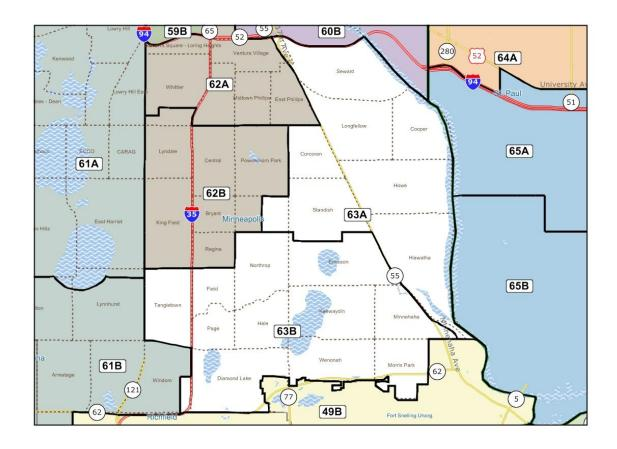
Neighborhoods: Lyndale, King Field, Central, Powderhorn Park, Bryant, Regina, portion

of Whittier, portion of Bancroft

Senate District 62:

Description: Consists of South Minneapolis communities surrounding the Interstate

35W corridor



House District 63A:

City/County: Minneapolis; within Hennepin

Neighborhoods: Seward, Longfellow, Cooper, Howe, Hiawatha, Corcoran, Standish,

portion of Bancroft

House District 63B:

City/County: Minneapolis; within Hennepin

Neighborhoods: Tangletown, Field, Northrop, Page, Hale, Diamond Lake, Ericsson,

Keewaydin, Minnehaha, Wenonah, Morris Park, portion of Windom

Senate District 63:

Description: Consists of portions of South Minneapolis south of Interstate 94 and surrounding Highway 55 and the Lake Nokomis Area



House District 64A:

Cities/County: Portion of St. Paul (31,725), Lauderdale (2379), Falcon Heights (5321);

within Ramsey County

Planning Districts (St. Paul): all of St. Anthony Park, all of Hamline-Midway, all of Como,

portion of North End

House District 64B:

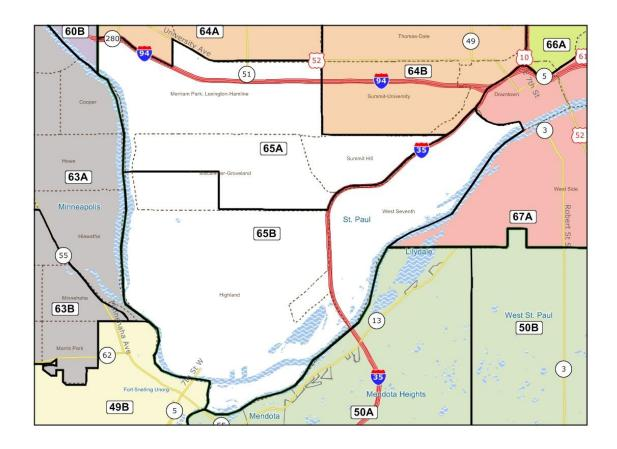
City/County: St. Paul; within Ramsey

Planning Districts: All of Thomas-Dale, all of Summit-University (including the entire old

Rondo neighborhood), portion of Downtown, portion of North End

Senate District 64:

Description: Consists of the Cities of Falcon Heights and Lauderdale, and the St. Paul Planning Districts of St. Anthony Park, Hamline-Midway, Como, Thomas-Dale, Summit-University, as well as portions of Downtown and North End



House District 65A:

City/County: St. Paul; within Ramsey

Planning Districts: All of Merriam Park, Lexington-Hamline; all of Summit Hill; majority

of Macalester-Groveland

Notes: Macalester College is completely within this District.

House District 65B:

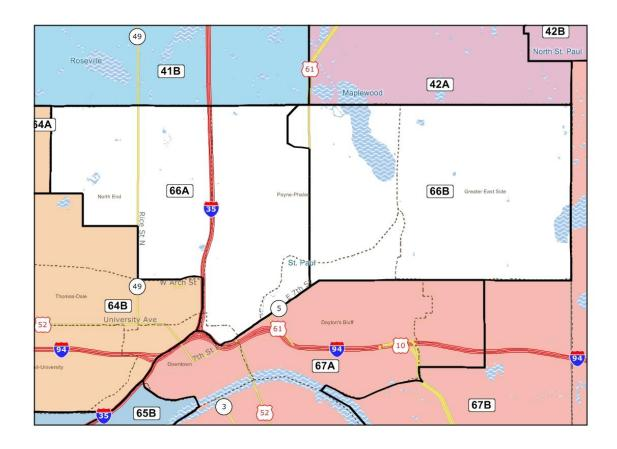
City/County: St. Paul; within Ramsey

Planning Districts: All of West Seventh; all of Highland; portion of Macalester-Groveland

Senate District 65:

Description: Consists of the full Planning Districts of Merriam Park, Lexington-Hamline;

Summit Hill; Macalester-Groveland; West Seventh; Highland



House District 66A:

City/County: St. Paul; within Ramsey

Planning Districts: Majority of North End; portion of Payne-Phalen; portion of Dayton's

Bluff; portion of Downtown

Notes: 30.38% of the population in this district identified in Census as Asian.

House District 66B:

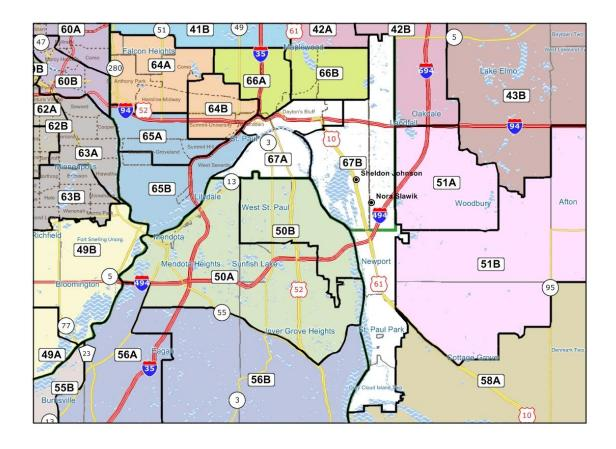
City/County: St. Paul; within Ramsey

Planning Districts: All of Greater East Side; portion of Payne-Phalen; portion of Dayton's

Bluff

Senate District 66:

Description: Consists of all of the St. Paul Planning Districts of Payne-Phalen, Greater East Side, and portions of North End and Dayton's Bluff



House District 67A:

City/County: St. Paul; within Ramsey

Planning Districts: All of West Side; portions of Downtown, Dayton's Bluff and Battle

Creek-Highwood

House District 67B:

Cities: Portion of St. Paul (16,221); portion of Maplewood (14,523); all of St. Paul Park

(5279), Newport (3435), and Grey Cloud Island (289) **Counties:** portion of Ramsey; portion of Washington

Planning Districts (St. Paul): Majority of Battle Creek-Highwood

Pairing: The slow growth rate of population in St. Paul, the odd shape of Maplewood, and the proximity of their residences resulted in the pairing of Sheldon Johnson (DFL) and Nora Slawik (DFL).

Senate District 67:

Description: Consists of all of the West Side and Battle Creek-Highwood Planning Districts, portions of Downtown and Dayton's Bluff, a portion of the City of Maplewood, and the full cities of Newport, St. Paul Park and Grey Cloud Island